


Cambridge International Examinations Cambridge International Advanced Subsidiary and Advanced Level

GEOGRAPHY

Paper 2 Advanced Physical Options INSERT

9696/23 October/November 2014

1 hour 30 minutes



READ THESE INSTRUCTIONS FIRST

This Insert contains all the Figures and the Photograph referred to in the questions.

This document consists of ${\bf 5}$ printed pages and ${\bf 3}$ blank pages.



Fig. 1 for Question 1

Outline soil profiles

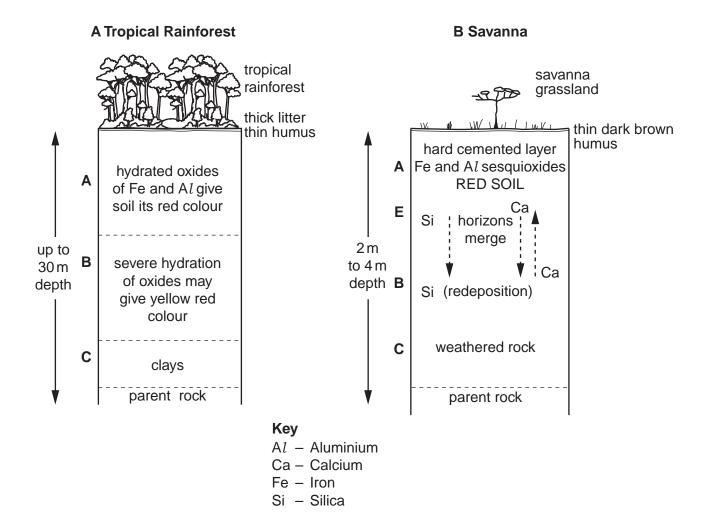
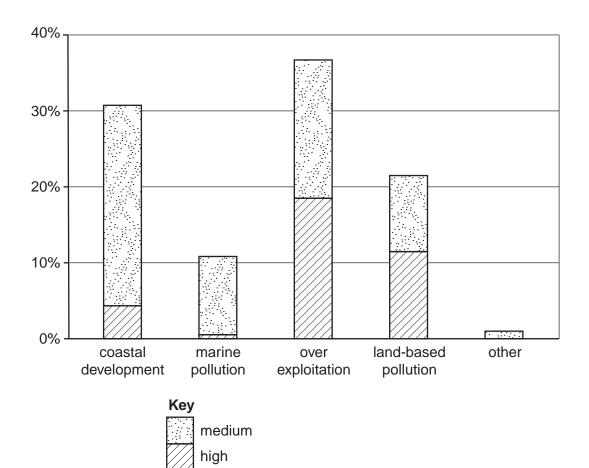


Fig. 2 for Question 4



Percentage of coral reefs threatened by changes to the conditions necessary for coral growth

Photograph A for Question 6

Satellite image of a tropical storm, 'hurricane Ivan'




Fig. 3 for Question 7





5

6 BLANK PAGE

© UCLES 2014

7

BLANK PAGE

BLANK PAGE

Copyright Acknowledgements:

 Question 6 Photograph A
 © http://environment.nationalgeographic.com/environment/natural-disasters/hurricane-profile/

 Question 7 Fig. 3
 © M.C. Peel, B.L. Finlayson & T.A. McMahon; Koppen_World_Map_Hi-Res.png.

Permission to reproduce items where third-party owned material protected by copyright is included has been sought and cleared where possible. Every reasonable effort has been made by the publisher (UCLES) to trace copyright holders, but if any items requiring clearance have unwittingly been included, the publisher will be pleased to make amends at the earliest possible opportunity.

Cambridge International Examinations is part of the Cambridge Assessment Group. Cambridge Assessment is the brand name of University of Cambridge Local Examinations Syndicate (UCLES), which is itself a department of the University of Cambridge.